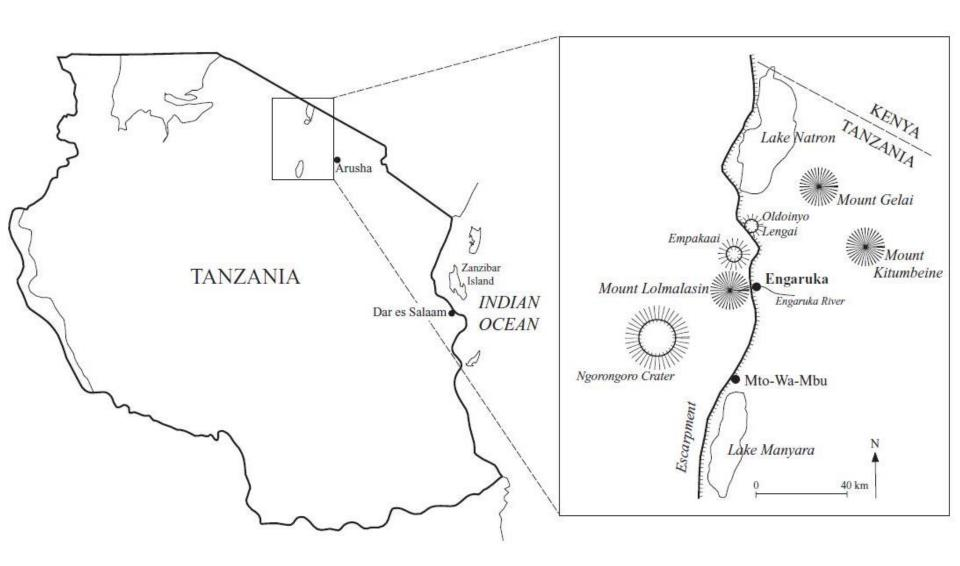
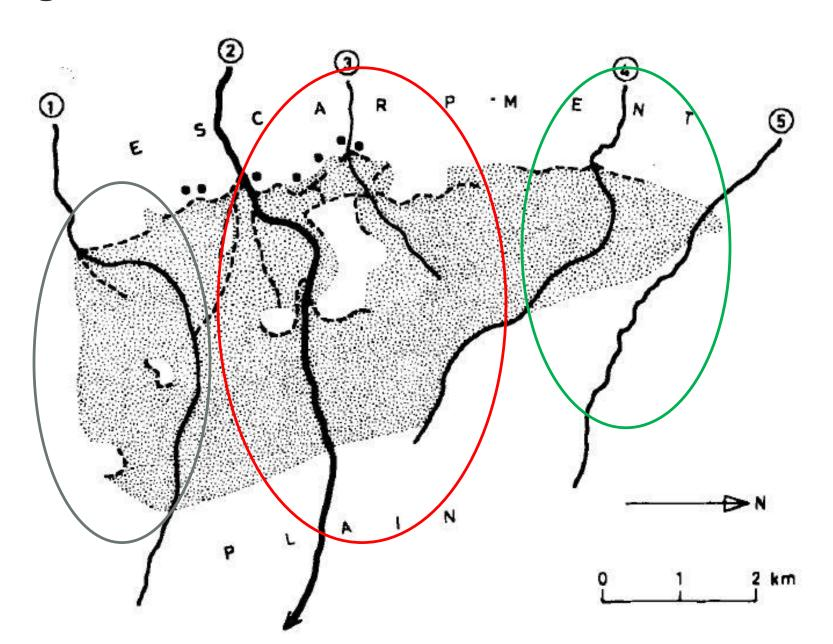
Near Surface Archaeological Prospection in the Ancient Engaruka Farmland (Tanzania)

George Watene Chege


Engaruka Site



Engaruka Site



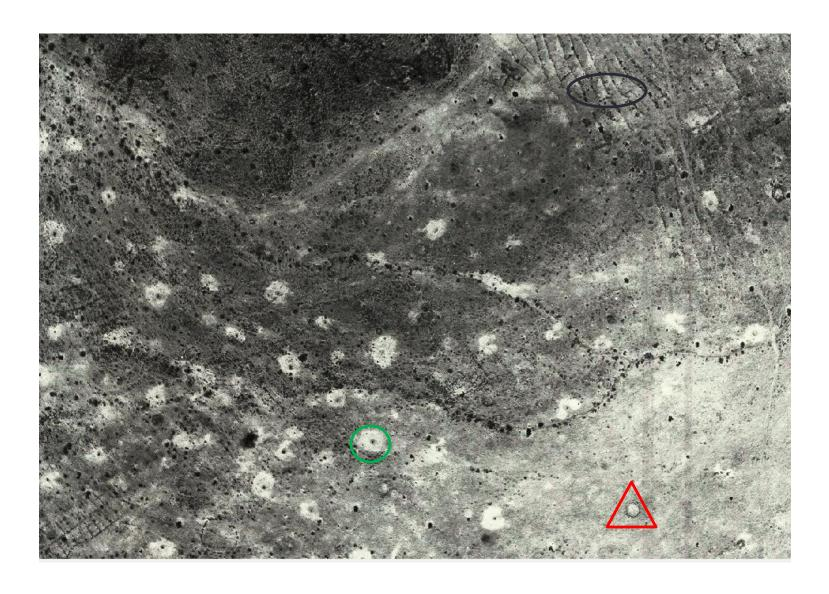
Stone Bordered farms- Sourthern Region




Google Earth March 2014



Central Farms



Terraces



Stone Cairns




Stone Circles





Northern Farms




Buried and Encroachment

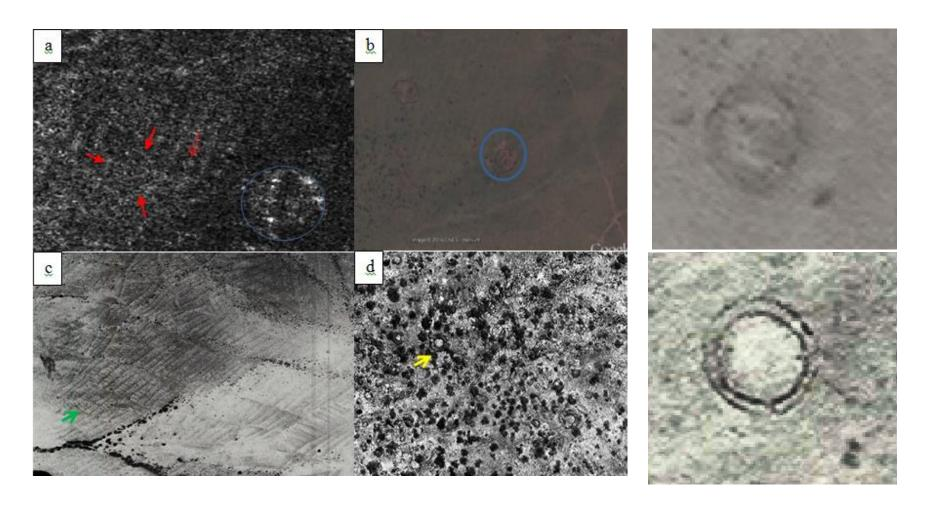


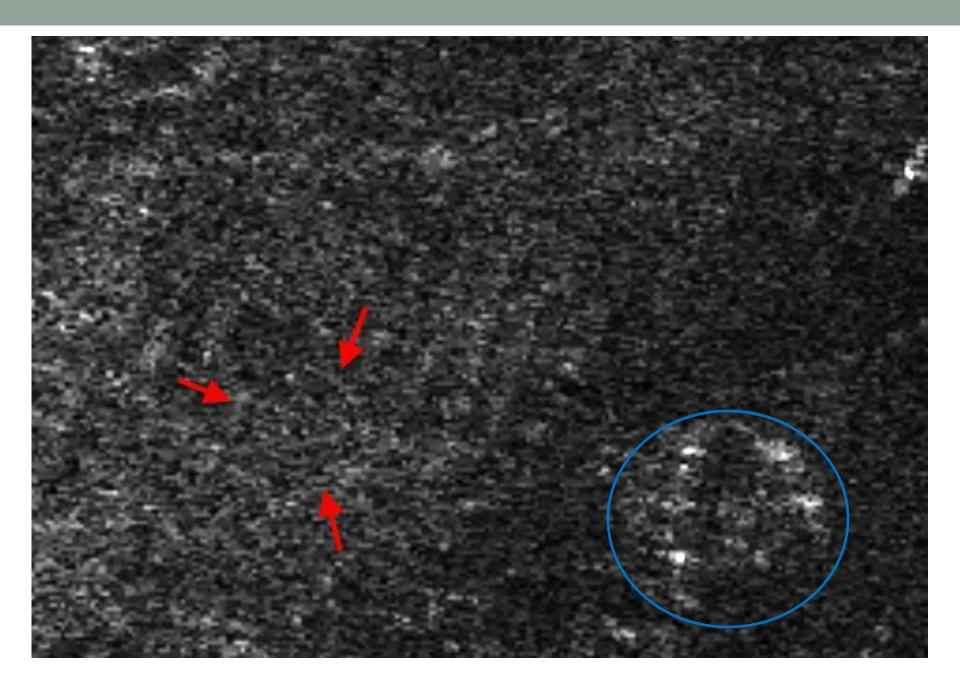


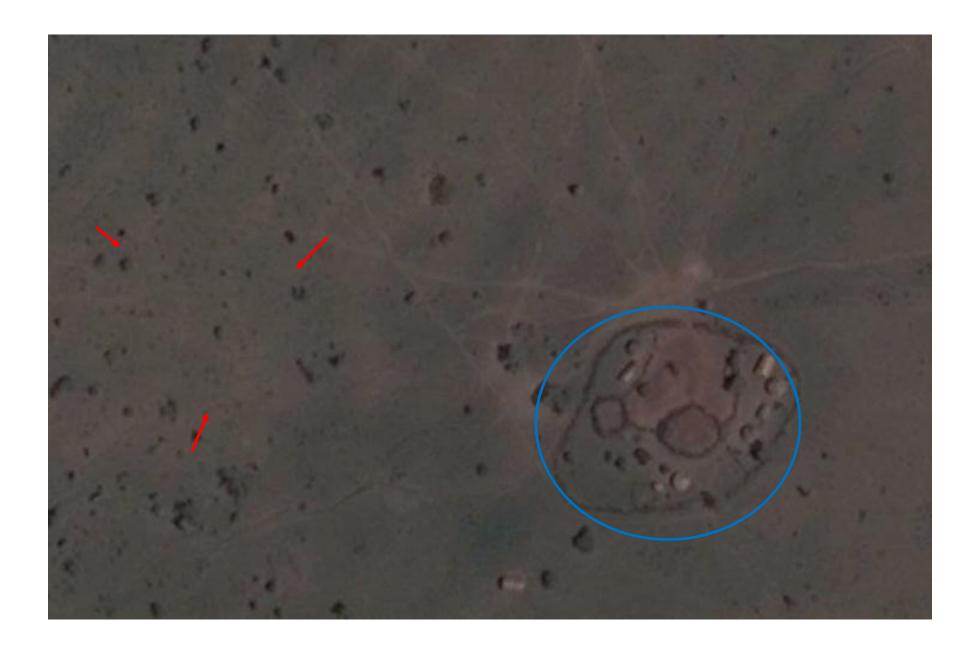
ALOS PALSAR 2



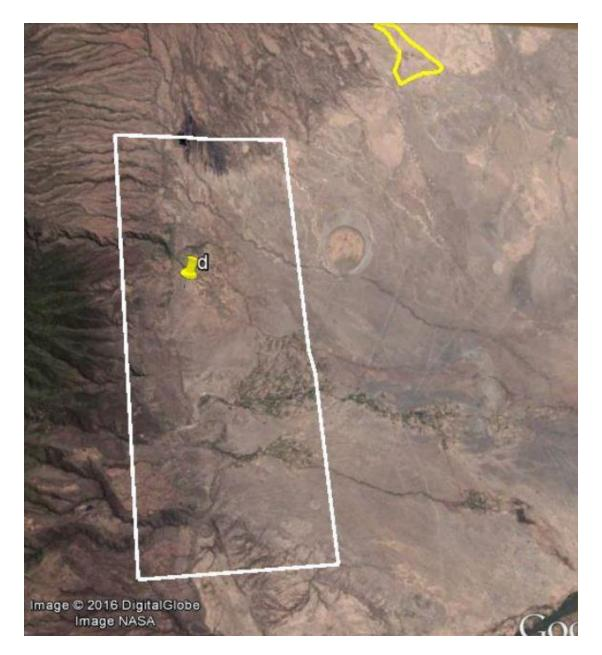
Possible Buried Stone Circle



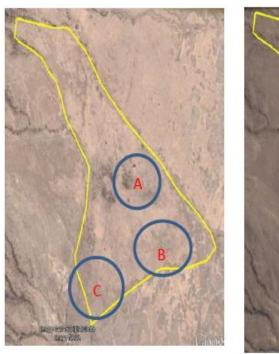


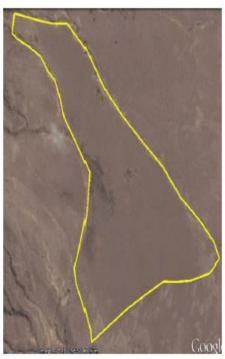


Possible buried farms



Google Earth Covering by topsoil





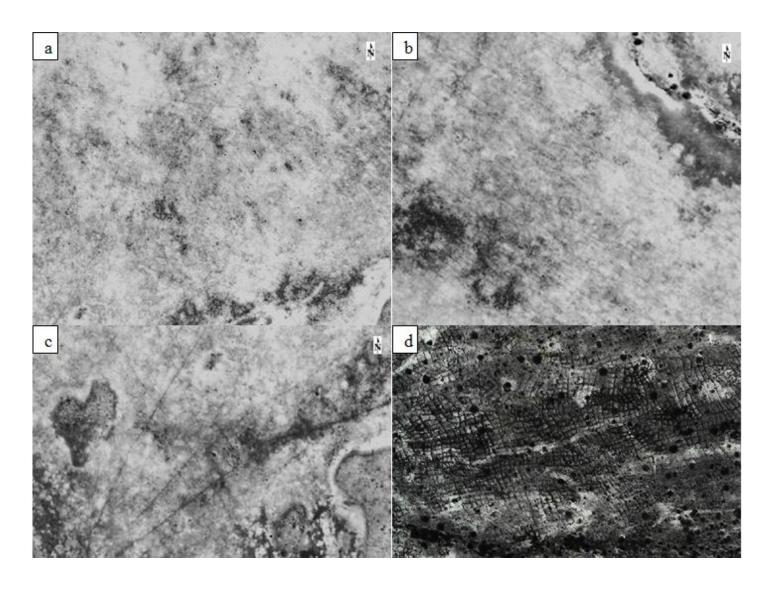








QuickBird Panchromatic



Questions & Comments

Thank you